

Tomb 1 at Ras Al-Jinz RJ-1 and Associated Bone Pits Hervé Guy, Olivia Munoz

▶ To cite this version:

Hervé Guy, Olivia Munoz. Tomb 1 at Ras Al-Jinz RJ-1 and Associated Bone Pits. Serge Cleuziou & Maurizio Tosi, 2d Edition by Dennys Frenez & Roman Garba. In the Shadow of the Ancestors, 2d Expanded Edition, Ministry of Heritage and Tourism of the Sultanate of Oman, pp.225-228, 2018, 978-99969-3-201-4. hal-03761959

HAL Id: hal-03761959 https://cnrs.hal.science/hal-03761959

Submitted on 2 Sep 2022

HAL is a multi-disciplinary open access archive for the deposit and dissemination of scientific research documents, whether they are published or not. The documents may come from teaching and research institutions in France or abroad, or from public or private research centers. L'archive ouverte pluridisciplinaire **HAL**, est destinée au dépôt et à la diffusion de documents scientifiques de niveau recherche, publiés ou non, émanant des établissements d'enseignement et de recherche français ou étrangers, des laboratoires publics ou privés.



Distributed under a Creative Commons Attribution - NonCommercial - NoDerivatives 4.0 International License

Window 17


Tomb 1 at Ras Al-Jinz RJ-1 and Associated Bone Pits

Hervé Guy & Olivia Munoz

Tomb 1 at RJ-1 was excavated during three seasons by the Joint Hadd Project, between 2002 and 2004. Only the underground part of the monument remained, built in a round excavation, 30 to 40 cm deep, cut down to the bedrock through the sediment of the early 3rd millennium settlement. It was 8 metres in diameter and divided into two sectors by a partition wall running more or less east-west across the diameter. Each part was then divided into four chambers by three walls, making eight compartments in all. Over this preserved part, one can imagine a pavement of large flat slabs, of which only one remained. The elevation of the upper part is unknown, but one may hypothesize that it consisted of only four chambers, as part of the dividing walls were only meant to support the pavement slabs. According to the material found, the use of the tomb may have lasted two to three centuries, around 2550-2350 BC. There is evidence that the tomb was then dismantled, levelled to the ground. The stones of the upper part and the large slabs covering the lower part were recovered, probably to build another tomb nearby, and the lower part was filled with clean yellow clay from the plain, that had to be transported half a kilometer to the top of the mesa where RJ-1 is located (Figure 17.1).

FIGURE 17.1.

A kite view of tomb 1 at RJ-1 and three associated pits (photograph Joint Hadd Project, Y. Guichard).



Hervé Guy • Institut National de Recherches Archéologiques Préventives • herve.guy@inrap.fr Olivia Munoz • Maison de l'Archéologie et de l'Ethnologie, Nanterre • oliviamoz@gmail.com

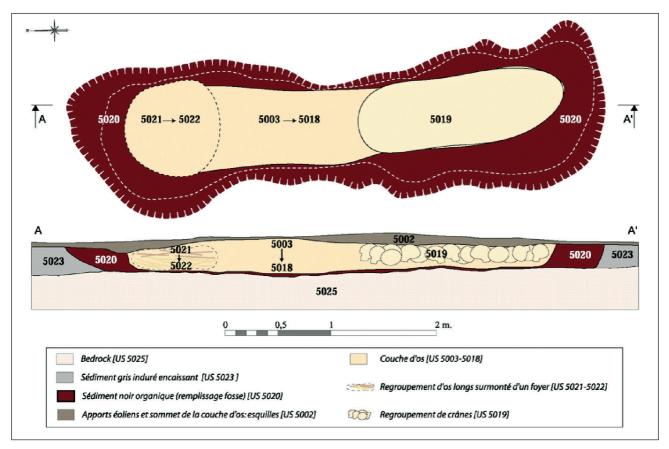


FIGURE 17.2. Plan and longitudinal section of Pit 1 (Joint Hadd Project, O. Munoz).

Some two meters south of the monument, directly below the surface, were discovered three elongated parallel pits full of dislocated human bones and dug through the previous sediment to the bedrock. It is unclear whether they were dug simultaneously or at different times, although the latter seems likely (Figure 17.2). More than 22,000 bone fragments were collected between the tomb (ca. 2500) and the pits, allowing a partial understanding of the buried population and the funerary practices. With a few exceptions, the bones found inside the tomb were not connected with one another. This can probably be explained by the fact that no complete bodies were deposited in the subterranean part of the grave, and that the bones and bone fragments found there fell from the upper part at the time the monument was destroyed.

Inside the pits, the bones were always separated from the inner surface of the excavations by a black sediment rich in organic components, suggesting that they were deposited in a container, perhaps made of wooden planks, that had since long disappeared. At first sight, the bones found in bone pit 1 appeared dislocated and disorganised, until a group of 28 skulls was uncovered when excavating the southern part. To the north, many long bones of lower and upper limbs, well preserved, were arranged as a polygon around a possible hearth. A grouping of long bones was also detected in pit 2. On various occasions, some bones were still anatomically connected, mainly fragments of hands, feet and rachis. In two cases foetal bones were discovered together. It is impossible to tell if these were still grouped together when the bones were moved from the grave to the pit or if the stillborn babies were directly deposited in the pit.

Half of the bones found in pit 1 were burnt. These were mainly located in the upper part of the filling while deeper only some areas appear to have been in contact with combustion heat. It ranges from traces of rapid stoking (40%) to long burning at high temperature (60%). Almost all were burnt when the flesh was gone, with a few exceptions, as for instance four vertebras which were still connected and appear to have been burnt fresh. North of the pit, a hearth was probably set in the upper part of the filling and all the bones were deeply burnt. A few burnt bones here were also found in pits 2 and 3, usually burnt at low temperature, and almost none in the tomb itself (Figure 17.3).

This leads us to conclude that the corpses were first deposited in the upper part of the tomb. When the flesh was gone the bones were removed and deposited in pits. One may imagine that the pits were dug on the occasion of such activities, which occurred at least twice during the use of the grave until it was eventually emptied and destroyed. On this occasion, the operators did not hesitate to remove some corpses that were not completely fleshless, probably the last ones deposited in the tomb, as demonstrated by the persistence of some anatomical connections in the pit. The bones were not simply thrown into the pits but often reorganized according to categories, a practice common in all collective burials across the world.

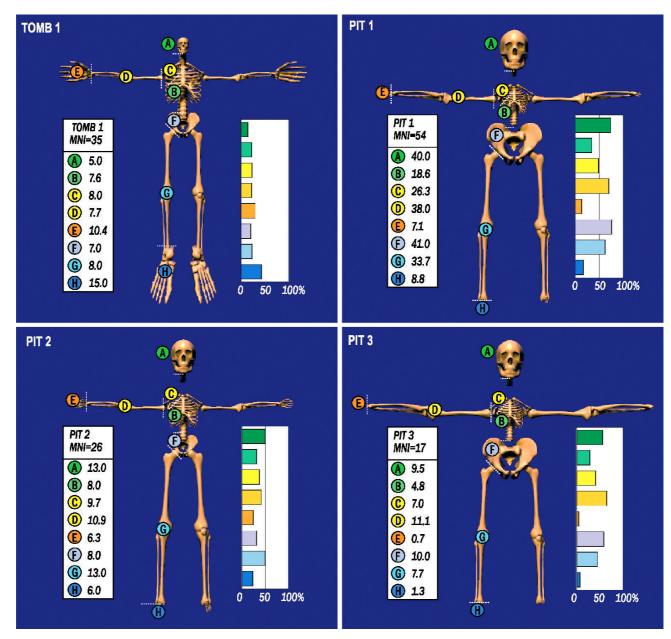


FIGURE 17.3. Anamorphic representation of the bones found in Grave 1 and the three pits. The size of each one is determined by its frequency in the tomb or the pit. (Olivia Munoz. using software Poser 3.0TM).

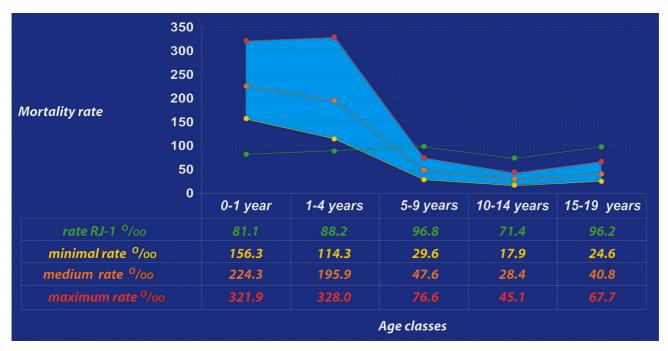


FIGURE 17.4. The age of the dead found in Tomb 1 compared with the average date of mortality in an archaic population. To the left of the diagram, the lack of young infants and of children below 5 years is obvious, leading to the conclusion that most of them were buried elsewhere.

The bones found in such burials are also an important source of information about the population of that time. Despite the high fragmentation of the bones and the fact that they were mixed, it was established that at least 74 individuals were buried in tomb 1 and the pits, although the figure could be much higher, up to over 100 (Figure 17.4). Tomb 1 contained the remains of at least 20 women, 16 men, and 15 children below 15 years of age, whose sex could not be determined. A comparison of the number of young children with the average rate of death in an archaic population indicates that children below 5 were much fewer than expected, thus indicating that at least some of them were buried elsewhere, as indicated by the discovery of five tombs of babies or young children in buildings I and II at RJ-2 that are contemporaneous with the grave. The average size of adult individuals was

around 1.6 m, men being taller than women. The pathologies that could be observed on the bones may partly be due to occasional food stress, and repetitive physical activity or working accidents, but do not attest to systematic violence.

These excavations clearly demonstrate the complexity of funerary rituals and practices in Umm an-Nar burials. They complement the observations already made at Al-Sufouh, Hili North A, Hili N or Al-Abraq. The dead bodies went through complicated processes that ended with mixing all of them in the community of ancestors. On the other hand, it also confirms that the monuments in which such process partly took place were dismantled after two or three centuries of use, when new ones, usually larger, were built, confirming the importance of these funerary rituals in social and kinship politics

Serge Cleuziou & Maurizio Tosi

IN THE SHADOW OF THE ANCESTORS

THE PREHISTORIC FOUNDATIONS OF THE EARLY ARABIAN CIVILIZATION IN OMAN

second expanded edition

Edited by Dennys Frenez & Roman Garba

Published by the

Ministry of Heritage and Culture

Sultanate of Oman

2018



www.mhc.gov.om

Ministry of Heritage and Culture Sultanate of Oman

P.O. Box 668 P.C. 113 Khuwair, Muscat Phone: +968 24 64 13 00 Fax: +968 24 64 13 31 Email: info@mhc.gov.om Web Site: www.mhc.gov.om

© Serge Cleuziou & Maurizio Tosi 2018

In the Shadow of the Ancestors. The Prehistoric Foundations of the Early Arabian Civilization in Oman (second expanded edition).

1. Arabia. 2. Oman 3. Archaeology. 4. Prehistory 5. Antiquities.

This publication is in copyright. Subject to statutory exception and to the provisions of relevant collective agreements, no reproduction of any part may take place without the written permission of the Ministry of Heritage and Culture, Sultanate of Oman.

First published 2018

Printed in the Sultanate of Oman

ISBN: 978-99969-3-201-4 (hardback)

Front cover: Alignment of Hafit type tombs at Al-Ayn © Roman Garba Back cover: Hafit type tombs at Shihr Jaylah © Roman Garba

Note: The maps in this book are historical and cannot be modified as they are specifically drawn for that period only and they do not reflect political, geographical and administrative boundaries. The Geographical Place Names (GPN) in these maps are not written by the Arabic Standardized Romanization System applied in the National Survey Authority of Oman (NSA).

Table of Contents

Foreword <i>Cornerstones of Archaeological Research in Oman</i> , by H.H. Haitham bin Tariq Al-Said	ix
Editorial Note A Posthumous Expanded Edition, by D. Frenez & R. Garba	xi
Acknowledgements	XV
In Memoriam of Serge Cleuziou, 1945-2009 An Arabian Explorer in a Cartesian Mind, by M. Tosi [†]	xix
In Memoriam of Maurizio Tosi, 1944-2017 A Scientist of Curiosity, by D. Frenez	XXV
Chapter 1 • A Land of Many Landscapes for Greater Opportunities	1
Chapter 2 • The Search for the Earliest Humans in Oman	17
<i>Window</i> 1 On the Trail of the First Humans in Oman, by J. Rose	32
Chapter 3 • From Early Hunters to the Last Foragers	37
Window 2 Early Herders at A-Buhais 18, by M. Uerpmann & HP. Uerpmann	64
<i>Window 3</i> <i>Earliest Cultures along the Coastlands of Oman</i> , by V. Charpentier	66
<i>Window</i> 4 Sea Mammals and Humans in the Oman Peninsula, by V. Charpentier & S. Méry	69
Chapter 4 • The Great Transformation	71
<i>Window 5</i> <i>The Middle Holocene Fishermen Settlement of KHB-1</i> , by F. Cavulli & S. Scaruffi	109
<i>Window 6</i> The Prehistoric Graveyard at Ras Al-Hamra RH-5, by S. Salvatori	117
<i>Window 7</i> Funerary Practices at Ras Al-Hamra RH-5. New Data from 2005/2009, by O. Munoz	122
<i>Window</i> 8 Shell-Midden Economy in the Fourth millennium BC, by M. Uerpmann & HP. Uerpmann	126
<i>Window 9</i> Marine Turtles from Ras Al-Hamra RH-5, by M. Delfino & J. Frazier	128
<i>Window</i> 10 <i>Neolithic and Early Bronze Age Occupations at HD-5</i> , by F. Borgi & E. Maini	130

<i>Window</i> 11 <i>Bead Production in the Late Neolithic Communities of Coastal Oman</i> , by M. Buta, D. Frenez, E. Bortolini, V. Charpentier & J.M. Kenoyer	135
Window 12 Jabal Al-Aluya. An Inland Neolithic Settlement, by M. Lemée & G. Gernez	142
<i>Window</i> 13 <i>The Hafit Settlement HD-6 at Ras Al-Hadd</i> , by V.M. Azzarà & M. Cattani	146
Window 14 The Early Metallurgy of the Oman Peninsula, by C. Giardino	151
<i>Window</i> 15 Analysis of Stone and Metal Artifacts from HD-6, HD-10 and HD-1, by R.W. Law <i>Window</i> 16	160 189
The Earliest Camel Remains of Oman from Ras Al-Hadd HD-6, by A. Curci & M. Carletti	189
Chapter 5 • A Great Society Emerges under the Eyes of the Ancestors	195
<i>Window</i> 17 <i>Tomb 1 at Ras Al-Jinz RJ-1 and Associated Bone Pits</i> , by H. Guy & O. Munoz <i>Window</i> 18	225 229
Zukayt and the Burial Fields of Wadi Halfayin, by E. Bortolini	
Chapter 6 • Taming the Desert with Oases and Herds	233
<i>Window</i> 19 <i>Animal Economy in an Early Oasis Settlement</i> , by M. Uerpmann & HP. Uerpmann <i>Window</i> 20	254 256
Earliest Potteries in the Oman Peninsula, by S. Méry	
<i>Window</i> 21 An Early Third Millennium BC Madbassa?, by S. Cleuziou [†]	259
<i>Window</i> 22 The Early Oasis Settlements of the Hajar Region, by J. Orchard & J. Orchard [†]	261
Chapter 7 • Trade and the Beginnings of Seafaring in the Indian Ocean	267
<i>Window</i> 23 <i>Copper from Magan for the Mesopotamian Cities</i> , by G. Weisgerber [†]	301
<i>Window</i> 24 From Green to Red. Smelting Red Copper from the Green Ore, by G. Weisgerber [†]	303
<i>Window</i> 25 Indus Pottery in the Oman Peninsula, by S. Méry	306
<i>Window 26</i> <i>Reconstructing an Early Bronze Age Boat</i> , by T. Vosmer	309
<i>Window</i> 27 <i>Early Bronze Age Navigation and Trade Routes</i> , by T. Vosmer	314
<i>Window</i> 28 <i>Bitumen from Ras Al-Jinz RJ-2</i> , by E. Badel	317
<i>Window 29</i> <i>The Manufacture of Conus sp. Shell Rings at the Site of HD-60</i> , by L.G. Marcucci	323
Chapter 8 • The Early Arabian Civilization at its Zenith	329

Window 30	366
Al-Ayn. A Small Settlement and Palm Tree Garden in Eastern Oman, by O. Blin	
Window 31	369
Copper Production as Seen from Al-Moyassar 1, by G. Weisgerber †	272
Window 32 Pat. A Logding Control of Earthy Civilization in Oman, by C.M. Cohlo & C.B. Thornton	373
Bat. A Leading Centre of Early Civilization in Oman, by C.M. Cable & C.P. Thornton	277
<i>Window</i> 33 <i>The Umm an-Nar Burial Pits of the Necropolis of Bat</i> , by S. Döpper & C. Schmidt	377
<i>Window</i> 34 The Umm an-Nar Settlement of Al-Zebah, by S. Döpper & C. Schmidt	381
<i>Window</i> 35 The Indus Civilization Trade with the Oman Peninsula, by D. Frenez	385
<i>Window 36</i> <i>Carnelian and Agate Beads in the Oman Peninsula during the Third to Second millennia BC</i> , by J.M. Kenoyer & D. Frenez	397
Chapter 9 • The Wadi Suq Period. Collapse and Transformation	411
Window 37	434
Copper in the Wadi Suq Period (Second millennium BC), by G. Weisgerber †	
Window 38	436
Adam North Graveyard in Central Oman, by G. Gernez & J. Giraud	
Chapter 10 • The Iron Age. New Developments on the Eve of History	441
Window 39	463
Long Collective Graves LCG-1 and LCG-2 at Daba, Musandam (Oman), by F. Genchi Window 40	470
Mudhmar East. An Iron Age Ritual Site at the Desert Margin, by G. Gernez & M. Jean	470
Window 41	473
Iron Age Buildings with a Pillared Room in the Oman Peninsula, by A. Benoist	
<i>Window</i> 42 <i>Iron Age Mining and Smelting in the Lizq Period</i> , by G. Weisgerber [†]	475
Window 43	477
The Early Iron Age in the Sultanate of Oman, by P.A. Yule	
Window 44	480
<i>Uqdat Al-Bakrah. An Early Iron Age Metal-Working Atelier just inside the Empty Quarter in Oman</i> , by F. Genchi, C. Giardino & P.A. Yule	
Window 45	488
The Fish-Eaters – Ichthyophagoi, by O. Nalesini	
Window 46	490
Ichthyophagoi their Culture and Economy during the Iron Age in Coastal Oman, by R. Loreto	
Window 47 Deal Art of Al University A Dealing and Underty has A E. Exacting	492
Rock Art of Al-Hajar Mountains. A Review and Update, by A.E. Fossati	E 00
Window 48 Triliths Hinterland Monuments of Ancient Nomads by R. Garba	500
Triliths. Hinterland Monuments of Ancient Nomads, by R. Garba	
Chapter 11 • Dhofar. The Land of Frankincense	511
Bibliography • Journals / Books / Papers	529